

Diving Volusia County's Artificial Reefs




History of Artificial Reefs of Volusia County



SS Commodore

Volusia County's oldest known artificial reef (shipwreck) was created in 1897 with the sinking of the SS Commodore.



Ormond Anchor Chasers and the Discovery of the SS Commodore



Concreted .43-caliber Remington rolling-block rifle matching the manifest of the SS Commodore [1] • November 1, 1887 - Present Ponce Inlet Lighthouse completed.

• January 1897 – The SS Commodore sinks ,with Stephen Crane on board, while running guns, ammunition, and Cuban freedom fighters to Cuba.

•1941 – Ponce de Leon Inlet Coast Guard Station opened.

•1941 – Ponce Inlet Port District was formed. [2]

•1940's – Ormond Anchor Chasers formed as a Dive Club. "The local non-profit organization was formed to encourage the sport of SCUBA diving through proper safe and sane diver training and practices."[3]



1985 – Peggy Friedmann, an English professor at Jacksonville University, meets Don Serbousek for the first time while researching the SS Commodore through Stephen Crane's book, "The Open Boat".
[4]




Photo Credit : Craig Trumbo

•1986 – May. Peggy and Don dive the wreck of the Commodore together for the first time. Later Kimberly Eslinger, 2002-2004, would investigate the site and write her Master's Degree thesis on the discovery of the Commodore. [5]

Photo of Don Serbousek

Don was a master diver and founding member of the Ormond Anchor Chasers. He was instrumental in helping create Volusia County's Artificial Reef Program.




Photo Credit : Bill Belleville

Don Serbousek was also an amateur paleontologist and is credited with finding the world's most complete Giant Ground Sloth in South Daytona.

Originally discovered in 1966, he kept it a secret until approached by Roger Alexon in 1975 who also found bones on the site. [6]

The Giant Ground Sloth on display at Daytona Beach's Museum of Arts and Sciences was discovered in 1975 at what is now Reed Canal Park.



Photo retrieved from http://www.fossil-treasures-of-florida.com/eremotherium.html

Verifying The Wreck As The Commodore

Ammunition and Remington rifles match a cargo list published in newspapers following the sinking of the Commodore.

"The match of the rifle caliber with the ammunition supports the identification of the site as Commodore." [1]



Photograph of a .43 caliber bullet recovered from the site of the Commodore.

Timeline of Volusia County's Artificial Reef Program

1940's – Redwood Wharton opens a fish camp in Ponce Inlet and purchases the Gay Wind that begins the area's charter boat fleet.

Late 60's – Redwood begins constructing a tire reef, "Wharton's Tire Reef" about four miles off the coast to create a fishing area closer to shore.



1932 photo of Redwood Wharton (right) holding redfish in front of a Main St. Bait and Tackle Store



Redwood's charter boat "Gay Wind"

Photos Courtesy Halifax Sport Fishing Club Archives

1967 – The Halifax Sportfishing Club is created to promote fishing in Volusia County. The first discussions are about creating an offshore fishing chart and creating artificial reefs closer to shore. Founder Johnny Hazouri and First President Tom Humphries have meetings at restaurants and clubhouses until a permanent home is built in 1995. (Carl Zimmerman, personal communication March 12, 2013.)

Early fundraisers were in the form of fish frys on the Dunlawton Causeway. Police would install reduced speed zones so that passers-by could stop and purchase fried fish plates.



Johnny Hazouri

A founding member of the Halifax Sport Fishing Club, he went on to co-found, with Royce Riehlman, the Greater Daytona Beach Striker Fishing Tournament in 1977.

Pictured here with his wife Ginny.



Photo Courtesy Carl Zimmerman

Greater Daytona Beach Striker Fishing Tournament

Johnny and Royce each took out loans against their homes to put together the \$25,000 purse for the first Striker Fishing Tournament. The first tournament featured over 100 boats and was at the time considered the richest prize of any offshore tournament in the world.

The tournament had its doubters, and in a June 12, 1977 News Journal article Hazouri says, "Those people who think we don't have good fishing around here, if they show up at the weigh station this afternoon, we're going to show them something." [7]




Photo Courtesy Halifax Sport Fishing Club Archives

Over 4,500 people came out to see the tournament's first weigh in. The tournament helped put Ponce Inlet on the map for marlin, sailfish and other offshore game fish.[7]



Photos Courtesy Halifax Sport Fishing Club Archives



•Late 1970's – Volusia County fishermen and divers approach the County Council about creating artificial reefs.

Peter Heebner of the Halifax Sportfishing Club and Halifax Reef Inc. along with Dan O'Brien, Port Authority Director, were instrumental in persuading the Army Corp of Engineers to issue the County a permit for the first artificial reefs. [2]

Volusia County works closely with and depends on the volunteer work of the Reef Team and Halifax Sport Fishing Club

2012 photo of Volusia County Council showing its appreciation of the Reef Team and HSFC's hard work throughout the years.



•1977 – Possible artificial reef sites are surveyed by Dr. Hayward Mathews, Ormond Anchor Chasers and Joe Halusky. Sites 1,2,3 and 4 were recommended.

•1979 - The Army Corps of Engineers issues permits for the first four artificial reef sites in Volusia County.

•1980 – The USS Mindanao becomes Volusia County's first permitted artificial reef. (Site 3) [2]



USS Mindanao

Launched in 1943, the USS Mindanao served as a engine repair ship in the South Pacific during WWII.

Shown heavily damaged after the ammunition ship USS Mt Hood exploded 350 yards from the USS Mindanao




1980 – Ormond Anchor Chasers are trained at Florida Sea Grant's first artificial reef diver training program. The Sea Grant extension agent was Joe Halusky. [2]



Photo Credit: Keith Mille

1981 – The first culverts are deposited to become artificial reefs on Site 2, Cracker Ridge. [2]


Hard and soft coral growth Site 2 (2005)




1988 – An additional 5 artificial reef sites are permitted, sites 5, 6, 7, 8, and 9. [2]



The old Port Orange Bridge became an artificial reef at site 5.



The Dunlawton Causeway Bridge rests as an artificial reef.



Beginnings of Volusia County Reef Research Dive Team



Photo of Joe Knott surveying the Antilles Star just four months after deployment.

1991- Under the recommendation of the Port Authority Coordinator, Dan O'Brien, the Ormond Anchor Chasers becomes the Volusia County Reef Research Dive Team (The Reef Team)

"The Ormond Anchor Chasers, a local dive club, originally began this endeavor. As the work load increased and training became a prerequisite, it became apparent that a larger, more formalized group was needed. Thus, the Volusia County Reef Research Dive Team came into existence."[8]



As described in the May 1994 publication of the "Port Authority Water Line," "The Volusia County Reef Research Dive Team, Inc. is a not-forprofit corporation whose sole **purpose is to assist the Port Authority to create and maintain artificial reefs.**" [8]

Documentation and Mapping of Artificial Reef Locations.

1993 – John Lane begins to map the locations of all the artificial reef deposits and surveys. He uses Loran – C to establish coordinates of each deposit within a site that further aids in the placement of additional deposits. [2]



John Lane was a member of the Ormond Anchor Chasers and founding member of the Volusia County Reef Research Dive Team.

John Lane ascending after a survey of Site 11.

Photo Courtesy John Lane and Volusia County Reef Research Dive Team.

This work, along with efforts from other Reef Team Members and the Halifax Sport Fishing Club, allowed for updated fishing charts of Volusia County's natural and artificial reefs.

In 1968, the HSFC produced its first Offshore Fishing Chart. Members used Loran –C to locate natural reefs and shipwrecks and placed large buoys to mark the site. [6]

Updated 2012 Offshore Fishing Chart produced by the HSFC

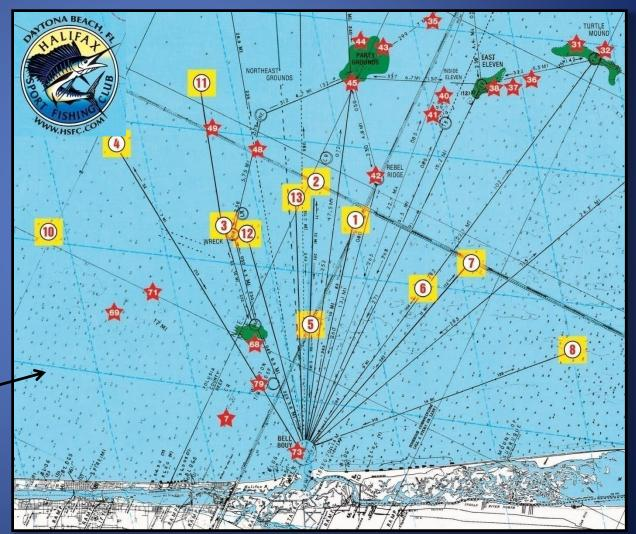


Image Courtesy Halifax Sport Fishing Club

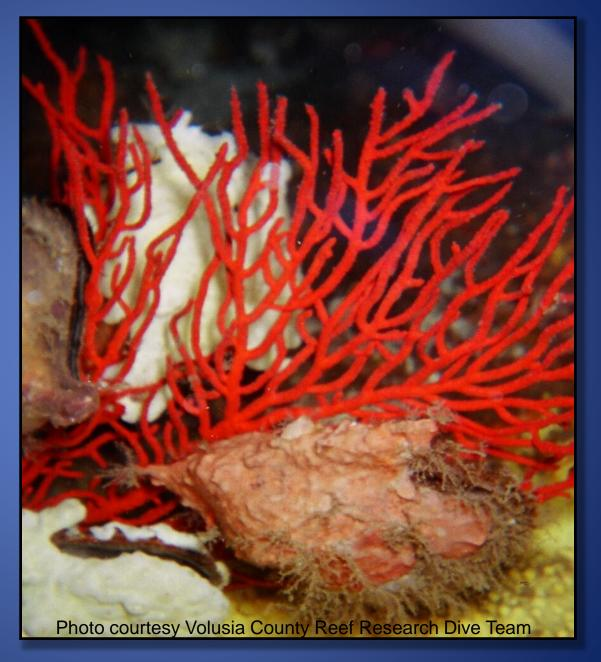
This early photo shows members of the Halifax Sport Fishing Club going offshore to mark reef locations with homemade buoys (1970's).



Photo Courtesy Halifax Sportfishing Club Archives

1995 – Sites 10, 11, 12 and 13 were permitted by the Army Corp of Engineers

Regal Sea Fan, *Leptogorgia hebes*, Site 13, 2005. The first deposits at this site were old car carriers and concrete culverts.



1998 – In order to make artificial reef locations more accessible to the public, Joe Nolin (Port Authority Manager) and the Reef Team begin publishing all of the artificial reef sites on the www.volusiareefs.org website. [2]

Example of site coordinates and description from http://www.volusiareefs.org/reefsiteinfo.htm

SITE 9


1996-Ship Lat/Long: (GPS) 29°21.23'N, 80°21.44'W

1996-The USN Intruder Planes are very scattered. Look a short distance to the southeast and to the east of the ship for the first few planes.

Site 9 is 33 nm from the inlet. It is a popular deep water, (135ft.) fishing site. In 1996, about two dozen USN Intruders and a 100 ft. ship were placed in the area. The ship is upright, intact and easy to find. However, the planes are very scattered and are not easy to find. This site is no longer an active permitted site.

Because of the depth, and sometimes strong currents, this site is not recommended for sport diving.

2000 - The US Government makes GPS signals more available, which greatly improves its accuracy. Old Loran – C data is converted to GPS latitude and longitude. This allows for an even more accurate mapping and description of the sites and makes it easier for fishermen and divers to locate artificial reef deposits. [2]



Reef Team Today

The Reef Team is currently composed of 12 members with many different interests diving artificial reefs. These interests include science, photography, videography, spear fishing, diver training, and general recreational diving.

The Reef Team meets the last Thursday of the month, excluding November and December. Meeting are held at the South Daytona Police Department Training Room at 7:30 p.m. The President is Joe Knott.

Macrophotography of Arrow Crab and Anemones.

Visit: http://www.volusiareefs.org/ for more information.




Reef Team Meetings

Meetings are open to the public and you do not have to be a team member or diver to attend.

Topics Of Discussion:

- Diver Survey Reports
- Offshore Diving Conditions
- Unusual Occurrences/Sightings
- Member Activities
- Upcoming Events
- Current Events and Topics
- Guest Speakers



Don't just lay around like a flounder...join the team!

Purpose of the Volusia County Reef Research Dive Team

The current purpose of the Reef Team is to assist the Port Authority with monitoring and surveying Volusia County's artificial and natural reefs. The Reef Team also assists with pre-drop surveys to investigate the proposed artificial reef site area.



Pre-Drop Surveys

Potential new sites must be evaluated before a permit can be issued. After a potential new site is determined, the Reef Team surveys the area to determine:

Absence of live bottom.

 To make sure the area does not already hold a "live bottom" or natural reef.

Ability of substrate to hold an artificial reef.

 Evaluate the ocean floor to make sure it is firm enough to support an artificial reef without sinking into the substrate and possibly becoming "sanded over."

Depth to limestone layer.

 Optimal conditions would be a 6-8" layer of sand over a layer of limestone. This would allow current to scour away the layer of sand once the artificial reef is in place, making the edges of the reef suitable for benthic growth and increasing the overall area of the reef.
 (H. Mathews, personal communication, March 11,2013.)

Artificial Reef Surveys

The purpose of monitoring artificial reefs is to:

• Document and verify reef deposit locations and any changes over time.

- Record biological activity including attached benthic growth, mobile invertebrate species, and juvenile/adult fish populations.
- Monitor the succession of new reefs.
- Detail any seasonal differences in fish and invertebrate populations.
- Detail any differences in fish and invertebrate populations between reef locales.

Blue Angelfish, *Holacanthus bermudensis*



The purpose of monitoring artificial reefs

- Differences between natural and artificial reefs
- Monitor organism range extensions or invasions



The Reef Team has monitored the increase in Lionfish abundance over the years.

Survey forms are completed in three parts

The **summary** details the dive including, conditions, crew members, and anything that describes the survey for that day. July 28th, 2006

Topic: Survey of the Antilles Star. Site 4 deployment area.

GPS WAAS Enabled 29 19 .201N 80 44 .781W

Loran 44519.7 61960.3

Survey for this days activities, the artificial reef site known as the Antilles Star. A vessel sunk in the site 4 area. She is 160 feet in length, sitting upright, facing SE with a 20 degree list to Port..

ASE

Y 1.96

7 1,26

Note list of 20° Poge 393

The New Dawne left the Ponce Inlet Boat Ramp at Mid day. The crew consisting of Capt. Tom Kinsey, Jim Standfast, and Joe Knott. The seas this day were 2 to 3 feet with a wind approximately 5 to 10 knots. Skies were clear, temperature in the high 80ies.

Upon reaching the destination, the ship was quickly found, and the anchor set. A 140 degree compass heading was taken at anchor. The divers, consisting of Jim Standfast and Joe Knott, donned their gear and with the assistance of Capt. Tom entered the water and descended the line. The visibility was good until they reached the 50 foot mark, this also was the area of the Pilot house roof. The thermo cline was at this location and the Temperature dropped dramatically, to 68 degrees.

From the anchor line could be seen on the ship about 6 Goliath Grouper in many sizes and more were observed in the lower section of the ship. Visibility at this point was 15 feet and the current was moderate around the ship. The team went in two different directions and observed the following.

Biological Data Survey Form

VOLUSIA COUNTY REEF RESEARCH DIVE TEAM INC. www.volusiareefs.org /surfm.doc 5/25/07

Bow Site Surveyed MINDANAO SITE 3 Reporter J.L. KINOTT Survey Date 8/9/08 Boat Name NEW DAWNE Boat Regist # FA. 91636 (Capt / Owner T. KINSE) Phone 761- 9478

 POSITION READINGS for the Survey, Anchored ? (Y 10)

 GPS
 2.9
 deg
 11/2.956 min N, 80 deg
 444.850 min W

 Regular GPS
 WAAS GPS (______, DGPS (______), Name/Model of GPS unit CALMUN 176 C MULP

 LORAN TDs
 _______, Name/Model of LORAN unit

DIVER DATA

Diver(s) J.L. KNOTT, J.STAND FAST Depth 92' fsw, Est. Distance Covered ft or entire wreck or pile

Time In 14:09 Bottom Time 56 MIN

BOTTOM is Culverts (__), Wreck (V, Natural Reef, (__) Scattered (__) Continuous (__), Max H20 ft . Marine Growth 2_____ inches, Bottom is Sand (V), Shell (V), Mud (__), Hand Penetration2705_inches

WATER, Horizontal Visibility <u>3ℓ</u> ft, Thermocline @<u>35</u> ft, Bot Temp <u>75</u> F, Bot Current is Nil, (__), Slight (<u>√</u>), Moderate, (_) Strong (_), to the _____ Specific Gravity _____. (Sea Test), Surface water color is <u>Brue</u> GREEN

WEATHER.....Winds 5 mph from N, Wave Height 2113 ft, Waves from EAST.

BIOLOGICAL DATA Use a number or REEF count codes: S = Single; F = Few, 2-10; M = Many, 11-100; A = abundant >100 Leave code blank for fish not seen.

Angelfis		count	_		-				Sur	geonfish	
Blue		F	Filefish		count	Mackerel					
	French			Scrawled			King		Tar		
	Gray	F	-			-	Spanish		Toa	dfish	
	Queen Eel		el	count				Turtles		count	
Baitfish		count		Green		Po	orgy	count		Leatherback	
	Cigar			Spotted			Sheepshead	F		Loggerhead	5
	Herring						Spottail Pin		Trig	gerfish	
	Silversides	A	FI	vingfish				1		Gray	F
Barracu	da, Great	F	Flounder		F	Puffer			Whales		
Batfish		-		Gulf (3 spots)	5	R	av	count		Shark	
Bigeye				Southern	F		Manta			Right	
Blenny		A	G	oatfish	1	-	S. Sting	5	Wrasse		coun
	Hairy	1	-	oby		Remora				Hogfish	
	Seaweed	A		rouper	count	Scorpionfish		-		slippery Dick	-
Boxfish	an ou	count	-	Black			eabass	count		Spanish	
	ScrawledCowfish		-	Gag	5		Belt'dSandfish	M	Sponges		coun
	Trunkfish		-	Goliath -	F	-	Black	M		Basket	
Butterfly			-	Nassau	1	-	Soapfish	F	-	YellowBoring	A
Banded				Rock Hind			Goupilai			. Gild in Sound	0
	Foureye			Scamp	1	S	hark	count	Hyc	roids, Feath,	
	Spotfin		-	Courte		-	Hammerhead	oount		icates	coun
Cardinalfish, two spot			G	runt	count		Nurse		1 cm	Sea Pork	A
Cobia			-	Porkfish	E		THUISO .		-	Sea Squirts	1.
Cod, Carolina Hake			-	Sailor Choice		S	napper	count	Bry	ozoans	
Damselfish		count	-	Spanish			Cubera	count	Barnacles		A
Damser	Beaugregory	F		Tomtate	A	-	Gray	F		t Corals	cour
	Cocoa (spot)	F	1.1	cks	count	-	Lane		001	Sea Rod	E
	Sergeant Major	P	Ja	Amber Great	Count	-	Red			Sea Rou Sea Fan	F
	Yello Tail Reef		-	lessor	count	-	Vermillion		-	Sea Whip	F
	reno ran reer		-	Crevalle	count	-	Yellowtail		-	Telesto	A
Drum		count	-	Rain Runner		-	1 enowian		Har	d Corals	cour
Black		count	-	Rain Runner		0	nook		na		cour
			1	awfish			padefish			Cup	A
Cubbyu Highhat		F			-			A	1	Ivory Bush	A
			Lionfish		F	Squirrelfish			Lobster		
Jackknife Detter			-			-				Florida	
Dolphin, Bottle, spotted					1				1	Slipper	1

Close Up Of Biological Data Survey Form

	VOLUSIA COUNTY REEF RESEARCH DIVE TEAM INC. www.volusiareefs.org /surfm.doc 5/25/07	
/	Bow	
and the second second	Survey Date 8/9/08 Site Surveyed MINDANAO SITE 3 Reporter J. L. KIND TT	
	Phone 761-9478 Boat Name NEW DAWINE Boat Regist # FA. 91630 (Capt / Owner T. KINSEY	*
	POSITION READINGS for the Survey, Anchored ? (Y /N) GPS 29 deg //956 min N, 80 deg 44 .850 min W Regular GPS (_) WAAS GPS (_), DGPS (_), Name/Model of GPS unit CARMIN 176 C MAP	
	GPS <u>29 deg 11 . 956 min N, 80 deg 44 . 850 min W</u>	
	Regular GPS () WAAS GPS (V), DGPS (), Name/Model of GPS unit GARMIN 1/6C MAR	
4 9	LORAN TDs, Name/Model of LORAN unit	
	DIVER DATA	
	Divertes 11, VAVOTT) STUNDEUST Time In 14,07 Bottom Time 56 MIN	
	Depth 92' fsw, Est Distance Coveredft or entire wreck or pile	
	BOTTOM is Culverts (), Wreck (_, Natural Reef ,() Scattered () Continuous (), Max Hi20 ft .<br Marine Growth 2 inches, Bottom is Sand (, Shell (, Mud (), Hand Penetration 2705 inches	
and a strategy and	WATER, Horizontal Visibility 30 ft, Thermocline @ 35 ft, Bot Temp 75 F, Bot Current is Nil, (_),	1. s
	Slight (), Moderate,) Strong), to the Specific Gravity (Sea Test), Surface water color is B20	EGREEN
	WEATHERWinds 5 mph from N, Wave Height 2103 ft, Waves from <u>EAST</u>	
	WEATHERVVINUS mpn nom //, Wave neight 200 h, Waves nom 2007.	

Biological Surveys are conducted using the Roving Diver Underwater Visual Assessment Method

This method uses visual surveys to assess fish and invertebrate populations[10] BIOLOGICAL DATA Use a number or REEF count codes: S = Single; F = Few, 2-10; M = Many, 11-100; A = abundant >100 Leave code blank for fish not seen,


Angelfish		count						Sur	geonfish		
Blue		F	Filefish		count	Mackerel					
	French			Scrawled			King		Tar	pon	
	Gray	F					Spanish	-	Toa	dfish	
	Queen		E		count				Turtles		count
Baitfish		count	-	Green		Po	orgy	count		Leatherback	
	Cigar			Spotted			Sheepshead	F		Loggerhead	5
	Herring						Spottail Pin		Trig	gerfish	
	Silversides	A	FI	yingfish				1		Gray	F
Barracu	da, Great	F	Flounder		F	Puffer		6175	Whales		
Batfish				Gulf (3 spots)	5	Ra	ау	count		Shark	
Bigeye				Southern	F		Manta		3.	Right	
Blenny		A	G	oatfish	1.15		S. Sting	5	Wrasse		count
	Hairy		G	oby		Re	emora		Hogfish		
	Seaweed	A	G	rouper	count	Sc	corpionfish			slippery Dick	
Boxfish		count		Black		Se	eabass	count		Spanish	
	ScrawledCowfish			Gag	5		Belt'dSandfish	M	Sp	onges	coun
	Trunkfish			Goliath -	F		Black	M		Basket	
Butterfly	fish			Nassau			Soapfish	F		YellowBoring	A
	Banded			Rock Hind				5			
	Foureye			Scamp		Sł	nark	count	Hyd	droids, Feath,	
	Spotfin			Real Street			Hammerhead		Tur	nicates	coun
Cardinalfish, two spot			G	runt	count		Nurse			Sea Pork	A
Cobia				Porkfish	F					Sea Squirts	
Cod, Carolina Hake				Sailor Choice		Sr	napper	count	Bry	ozoans	
Damselfish		count		Spanish			Cubera		Ba	macles	A
	Beaugregory	F		Tomtate	A		Gray	F	Soft Corals		count
	Cocoa (spot)	F	Jacks		count		Lane			Sea Rod	F
	Sergeant Major			Amber Great	F		Red			Sea Fan	F
	Yello Tail Reef			lessor	count		Vermillion			Sea Whip	F
				Crevalle			Yellowtail			Telesto	A
Drum Black Cubbyu		count		Rain Runner					Ha	rd Corals	coun
						S	nook			Cup	
		F	Ja	awfish		S	padefish	A		Ivory Bush	A
	Highhat		Lionfish		F	Squirrelfish			Lobster		
	Jackknife				1					Florida	
Dolphin	, Bottle, spotted		1							Slipper	

SEE MINDANAO STERIN REPORT.

Survey Site Sketch

Survey site sketches help document any changes in the locations of deposits, and a description of conditions that affect the dive.

Sketch of Mindanao site by Joe Knott, August 9, 2008



Becoming A Team Member

Team members must be experienced open-water divers and complete a fishes and invertebrates identification exam using Florida Sea Grant and Reef Environmental Education Foundation (REEF) monitoring techniques.




Differentiating similar species of fishes is very important to ensure the validity of the scientific data collected. Underwater these two species of groupers will look even more similar. After supplying your credentials and species identification training you will be required to dive with a team member and complete two underwater surveys. After fulfilling these requirements, you are officially part of the Volusia County Reef Research Dive Team!


A member dives the wreck of the Antilles Star, August 24, 2004



John Lane Artificial Reef

In August of 2012, the Volusia County Council voted unanimously to name Site 4 after John Lane, long time Ormond Anchor Chaser and the Volusia County Reef Research Dive Team's site verification manager and coordinator. "He has worked tirelessly and directly with us in making sure our federal permits are accurate. He's just an incredible resource", says Joe Nolin, the County's Artificial Reef Manager.[9]





Tips Diving Volusia County's Artificial Reefs

- Common sense is the key to any successful dive.
- Conditions in Volusia County can be more challenging than diving in South Florida...Dive Your Training.
- Plan Your Dive And Dive Your Plan.
- Attend Reef Team Meetings to better understand diving conditions and specifics about Volusia's offshore reefs.
- Call your local dive shop to find about underwater conditions before you leave.
- Only dive with local, experienced divers. Come to the meetings!



Photo Courtesy Volusia County Reef Research Dive Team

Identification Of Artificial Reef Invertebrates

Echinoderms

Sea Urchins

Variegated Sea Urchin


Photo Courtesy Volusia County Reef Research Dive Team

Echinoderms

Sea Stars

Small Spined Sea Star Echinaster spinulosus





Echinoderms

Sea Cucumbers

Three-Rowed Sea Cucumber Isostichopus badionotus





Sponges are one of the simplest multicellular animals and can be very difficult to identify to species. They are mostly identified in the field by their shape.





Photos Courtesy Volusia County Reef Research Dive Team

Tunicates




Encrusting Tunicate

Sea Pork

Sometimes mistaken for sponges, tunicates are complex animals with nervous, circulatory, and digestive systems.



Bryozoans




Tiny, colonial animals that form a colonial skeleton, but differ from corals in that each polyp-like animal, called a zooid, has its own mouth and anus.

Stony Corals



Ivory Bush Coral Oculina varicosa

Oculina is a very important coral to the health and ecology of Volusia County's Reefs





These corals lack a hard skeleton, like stony corals, but have a tough central core that gives these corals the ability to grow in upright, branching colonies.







References

[1] Eslinger, K.L. (2005). "And all the men knew the colors of the sea-"; Historical and Archaeological Investigations of the SS Commodore, Ponce Inlet, Florida. Unpublished Master's Thesis, East Carolina University, Greenville, North Carolina.

[2] Lane, J. (2012). A Brief History of Ponce de Leon Inlet and the Artificial Reefs of Volusia County. Retrieved from http://www.volusiareefs.org/briefhistory.htm

 [3] Safe Diving Eliminates Deaths, Anchor Chasers. (1968, August 4). Daytona Beach Morning Journal, 3B. Retrieved from http://news.google.com/newspapers?nid=1873&dat=19680804&id=72weAAAA
 IBAJ&sjid=iMkEAAAAIBAJ&pg=4827,689439

[4] 1987, January 5. "Found: Crane's 'Open Boat'". Newsweek, 52.

[5] The Shipwreck, Discovery, and Investigation of the SS Commodore. Lighthouse Archaeological Maritime Program, Inc. Retrieved from http://www.staugustinelighthouse.org/LAMP/Research/SS_Commodore [6] Lindley, D. (1976, October 17). Sloth! The Intriguing Story Of How Three Volusians Are Putting Us On The Science World's Map. Daytona Beach News Journal. Retrieved from http://news.google.com/newspapers?nid=1873&dat=19761017&id=e3E0AAAA IBAJ&sjid=NMoEAAAAIBAJ&pg=1072,348266

[7] Kahn, J. (2008, May 23). A Striking Start. Daytona Beach News Journal Online. Retrieved from http://www.zoominfo.com/CachedPage/?archive_id=0&page_id=-1874461341&page_url=//www.newsjournalonline.com/NewsJournalOnline/Sports/Outdoors/sptFISH01052308.ht m&page_last_updated=2008-05-23T20:06:42&firstName=John&lastName=Hazouri

[8] Ponce De Leon Port Authority. (1994). Volusia County Reef Research Dive Team. Volume 1, Number 4. Volusia County Government, FL

[9] Voules-Pulver, D. (2012, August 24). Volusia wants 'world's best artificial reef system'. Daytona Beach News Journal

[10] Schmitt, E.F., et al. (2002). Evaluating The Use Of Roving Diver and Transect Surveys to Assess the Coral Reef Fish Assemblage Off Southeastern Hispaniola. Coral Reefs 21: 216-223.